

| SCHEDULE OF JOINERY: | | | | |
|----------------------|------|--------|--------|-----|
| BLOCK NAME | NAME | LENGTH | HEIGHT | NOS |
| A (B) | D2 | 0.76 | 2.10 | 03 |
| A (B) | D1 | 0.90 | 2.10 | 09 |
| A (B) | D | 1.06 | 2.10 | 03 |

| SCHEDULE OF JOINERY: | | | | |
|----------------------|------|--------|--------|-----|
| BLOCK NAME | NAME | LENGTH | HEIGHT | NOS |
| A (B) | V | 1.00 | 1.20 | 03 |
| A (B) | W | 1.82 | 1.20 | 21 |

FAR & Tenement Details

| Block | No. of Same Bldg | Total Built Up Area (Sq.mt.) | Deductions (A | rea in Sq.mt.) | Proposed FAR Area (Sq.mt.) | Total FAR Area (Sq.mt.) | Tnmt (No.) |
|--------------|---------------------|---------------------------------|---------------|----------------|----------------------------------|----------------------------|------------|
| | - | | StairCase | Parking | Resi. | | |
| A (B) | 1 | 254.91 | 49.52 | 49.48 | 155.91 | 155.91 | 03 |
| Grand Total: | 1 | 254.91 | 49.52 | 49.48 | 155.91 | 155.91 | 03 |

Block :A (B)

| Floor Name | Total Built Up Area (Sq.mt.) | Deductions (A | vrea in Sq.mt.) | Proposed FAR Area (Sq.mt.) | | |
|---------------|---------------------------------|---------------|-----------------|-------------------------------|-----------|----|
| | Alea (Sq.IIII.) | StairCase | Parking | Resi. | (34.111.) | |
| Terrace Floor | 12.56 | 12.56 | 0.00 | 0.00 | 0.00 | 00 |
| Second Floor | 62.51 | 10.54 | 0.00 | 51.97 | 51.97 | 01 |
| First Floor | 62.51 | 10.54 | 0.00 | 51.97 | 51.97 | 01 |
| Ground Floor | 62.51 | 10.54 | 0.00 | 51.97 | 51.97 | 01 |
| Stilt Floor | 54.82 | 5.34 | 49.48 | 0.00 | 0.00 | 00 |
| Total: | 254.91 | 49.52 | 49.48 | 155.91 | 155.91 | 03 |

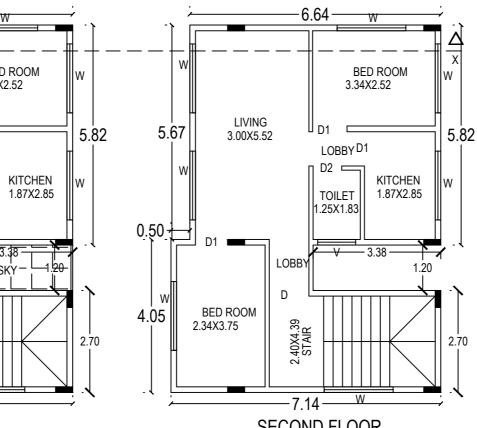
| DETA | AILS | OF RAIN | WATER H | IARVES1 | ING ST | RUCTURES | 5 |
|------|----------------|------------|------------|---------|---------|----------|---------------------------|
| | | EWEL 0.15M | | | _ | | EMPTY SPACE 0.1M DEPTH |
| PERC | FINE SAM | Reason 1 | | | | | FINE SAND COARSE SAND |
| | ARSE SAM | | 0.60M | 040M | 252 | | 20MM STONE AGGREGATE |
| | 0MM AGGREG/ | ATE | 0.50M | 2.00M | | | 40MM STONE AGGREGATE |
| | 0MM AGGREG/ | | 1.50M | 1.00M | | | |
| | CASING | | | ΤΠ | 1200 | 887/ | |
| 1 - | | | EFILLED PI | - | SECTION | | |
| FO | R REC | CHARGIN | NG BOREWE | EL PE | RCOLAT | ION PIT | |

| Block USE/SUBL | JSE Details | | |
|----------------|-------------|--------------|---|
| Block Name | Block Use | Block SubUse | |
| A (B) | Residential | Residential | В |

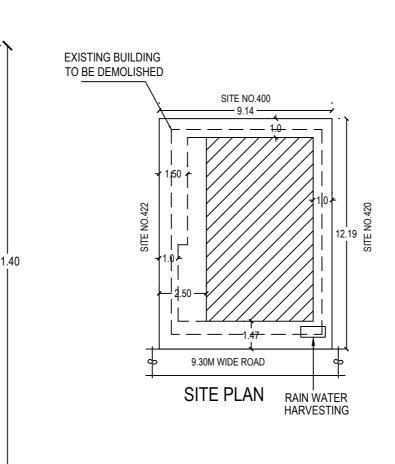
| Required | Parking(Ta | ble 7a) | | | |
|----------|-------------|-------------|----------|-------|----|
| Block | Туре | SubUse | Area | Un | ıİ |
| Name | Type | Subuse | (Sq.mt.) | Reqd. | |
| A (B) | Residential | Residential | 50 - 225 | 1 | |
| | Total : | | - | - | Γ |

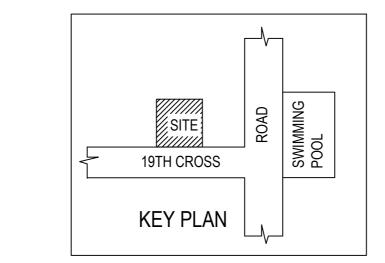
Parking Check (Table 7b)

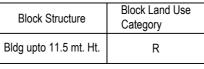
| Vehicle Type | Reqd. | | Achieved | |
|---------------|-------|---------------|----------|---------------|
| | No. | Area (Sq.mt.) | No. | Area (Sq.mt.) |
| Car | 3 | 41.25 | 3 | 41.25 |
| Total Car | 3 | 41.25 | 3 | 41.25 |
| Other Parking | - | - | - | 8.23 |
| Total | | 41.25 | | 49.48 |



SECOND FLOOR







| | Car | | |
|-------|------------|-------|-------|
| Prop. | Reqd./Unit | Reqd. | Prop. |
| - | 1 | 3 | 3 |
| | - | 3 | 3 |

Approval Condition :

| This Plan Sanction is issued subject to the following conditions : |
|----------------------------------------------------------------------------------------------------------------------------------------------------------------------------------------------------------------------------------------------------------------------------------------------------------|
| Sanction is accorded for the Residential Building at 18(OLD NO.421), 19TH CROSS, 1ST AND 3RD BLOCK, JAYANAGAR EAST, BANGALORE. Bangalore. a).Consist of 1Stilt + 1Ground + 2 upper floors+ terrace floor only. |
| 2.Sanction is accorded for Residential use only. The use of the building |
| shall not be deviated to any other use. 3.49.48 area reserved for car parking shall not be converted for any other purpose. |
| 4.Development charges towards increasing the capacity of water supply, sanitary and power main has to be paid to BWSSB and BESCOM if any. |
| Necessary ducts for running telephone cables, cubicles at ground level for postal services & space for dumping garbage within the premises shall be provided. |
| 6.The applicant shall INSURE all workmen involved in the construction work against any accident / untoward incidents arising during the time of construction. |
| 7.The applicant shall not stock any building materials / debris on footpath or on roads or on drains. The debris shall be removed and transported to near by dumping yard. |
| 8. The applicant shall maintain during construction such barricading as considered necessary to prevent dust, debris & other materials endangering the safety of people / structures etc. in & around the site. |
| 9. The applicant shall plant at least two trees in the premises. |
| 10.Permission shall be obtained from forest department for cutting trees before the commencement of the work. |
| 11.License and approved plans shall be posted in a conspicuous place of the licensed premises. The building license and the copies of sanctioned plans with specifications shall be mounted on a frame and displayed and they shall be made available during inspections. |
| 12.If any owner / builder contravenes the provisions of Building Bye-laws and rules in force, the Architect / Engineer / Supervisor will be informed by the Authority in the first instance, warned in |
| the second instance and cancel the registration if the same is repeated for the third time. 13.Technical personnel, applicant or owner as the case may be shall strictly adhere to the duties and responsibilities specified in Schedule - IV (Bye-law No. 3.6) under sub section IV-8 (e) to (k). |
| 14. The building shall be constructed under the supervision of a registered structural engineer. |
| 15.On completion of foundation or footings before erection of walls on the foundation and in the case |
| of columnar structure before erecting the columns "COMMENCEMENT CERTIFICATE" shall be obtained. |
| 16.Drinking water supplied by BWSSB should not be used for the construction activity of the building. |
| 17. The applicant shall ensure that the Rain Water Harvesting Structures are provided & maintained in |

I ne applicant shall ensure that the Rain Water Harvesting Structures are provided & maintained in good repair for storage of water for non potable purposes or recharge of ground water at all times having a minimum total capacity mentioned in the Bye-law 32(a). 18.If any owner / builder contravenes the provisions of Building Bye-laws and rules in force, the authority will inform the same to the concerned registered Architect / Engineers / Supervisor in the first instance, warn in the second instance and cancel the registration of the professional if the same

is repeated for the third time. 19. The Builder / Contractor / Professional responsible for supervision of work shall not shall not materially and structurally deviate the construction from the sanctioned plan, without previous approval of the authority. They shall explain to the owner s about the risk involved in contravention

of the provisions of the Act, Rules, Bye-laws, Zoning Regulations, Standing Orders and Policy Orders of the BBMP.

20.In case of any false information, misrepresentation of facts, or pending court cases, the plan sanction is deemed cancelled.

Special Condition as per Labour Department of Government of Karnataka vide ADDENDUM (HosadaagiHoodike) Letter No. LD/95/LET/2013, dated: 01-04-2013 :

1.Registration of

Applicant / Builder / Owner / Contractor and the construction workers working in the construction site with the "Karnataka Building and Other Construction workers Welfare Board"should be strictly adhered to

2. The Applicant / Builder / Owner / Contractor should submit the Registration of establishment and list of construction workers engaged at the time of issue of Commencement Certificate. A copy of the same shall also be submitted to the concerned local Engineer in order to inspect the establishment and ensure the registration of establishment and workers working at construction site or work place. 3. The Applicant / Builder / Owner / Contractor shall also inform the changes if any of the list of workers engaged by him.

4.At any point of time No Applicant / Builder / Owner / Contractor shall engage a construction worker in his site or work place who is not registered with the "Karnataka Building and Other Construction workers Welfare Board".

Note :

1.Accommodation shall be provided for setting up of schools for imparting education to the children o f construction workers in the labour camps / construction sites.

2.List of children of workers shall be furnished by the builder / contractor to the Labour Department which is mandatory.

3.Employment of child labour in the construction activities strictly prohibited.

4. Obtaining NOC from the Labour Department before commencing the construction work is a must. 5.BBMP will not be responsible for any dispute that may arise in respect of property in question. 6.In case if the documents submitted in respect of property in question is found to be false or fabricated, the plan sanctioned stands cancelled automatically and legal action will be initiated.

7. THE OWNER / BUILDER SHOULD ENSURE THE REQUIRED SAFETY MEASURES WHILE EXCAVATION FOR BASEMENT/FOUNDATION AND CONSTRUCTING THE BASEMENT/ FOUNDATION/STILT AND UPPER FLOORS WITH REGARD TO THE STABILITY OF THE STRUCTURE, SAFETY OF THE NEIGHBOURS AND CONSTRUCTION LABOURERS. OWNER/BUILDER WILL BE HELD RESPONSIBLE FOR ANY LAPSES IN THIS REGARD.

The plans are approved in accordance with the acceptance for approval by the Assistant Director of town planning (SOUTH) on date:18/11/2020 vide lp number: BBMP/Ad.Com./SUT/0682/20-21 _ subject to terms and conditions laid down along with this building plan approval.

This approval of Building plan/ Modified plan is valid for two years from the date of issue of plan and building licence by the competent authority.

ASSISTANT DIRECTOR OF TOWN PLANNING (SOUTH

BHRUHAT BENGALURU MAHANAGARA PALIKE

AREA STATEMENT (BBM

PROJECT DETAIL:

Authority: BBMP Inward No:

- BBMP/Ad.Com./SUT/0682 Application Type: Suvarna
- Proposal Type: Building Pe

Nature of Sanction: NEW Location: RING-II

Building Line Specified as

Zone: South Ward: Ward-169 Planning District: 210-Jayar

AREA DETAILS: AREA OF PLOT (Minimu

NET AREA OF PLOT COVERAGE CHECK

Permissible Proposed C Achieved N

Balance cove FAR CHECK Permissible Additional F

Allowable T Premium FA Total Perm. Residential Proposed F

Achieved Ne Balance FAI BUILT UP AREA CHECK Proposed B

Achieved Bu

Approval Date : 11/1

Color Notes COLOR INDEX

PLOT BOUNDARY ABUTTING ROAD PROPOSED WORK (0 EXISTING (To be retai EXISTING (To be dem

> OWNER OWNER'S CONTACT BALAKRIS NO.18(OL JAYANAGA

ARCHITEC **KIRAN KUM** NO:506,1ST 1ST PHASE,

PROJECT TI PLAN SHOW PROPERTY N JAYANAGAR NO: 60-31-18.

DRAWING

| | | SCALE : ^N 1:100 |
|------------------------------------------|---------------------------------------------------------------------------------|----------------------------|
| P) | VERSION NO.: 1.0.15 | |
| | VERSION DATE: 08/09/2020 | |
| | Plot Use: Residential | |
| 100.04 | Plot SubUse: Residential | |
| /20-21 Parvangi | Land Use Zone: Residential (Main) | |
| ermission | Plot/Sub Plot No.: 18(OLD NO.421), | |
| | Khata No. (As per Khata Extract): SI Locality / Street of the property: 19TH | |
| | JAYANAGAR EAST, BANGALORE. | |
| per Z.R: NA | | |
| | | |
| nagar | | |
| m) | (A) | SQ.MT. 111.42 |
| | (A-Deductions) | 111.42 |
| | | |
| Coverage area (75. overage Area (49.2 | • | 83.56 |
| et coverage area (4 | • | 54.82 |
| erage area left (25. | • | 28.74 |
| | a regulation 2015 (1.75) | |
| | g regulation 2015(1.75) nd II(for amalgamated plot -) | <u> </u> |
| DR Area (60% of Pe | erm.FAR) | 0.00 |
| R for Plot within Im | pact Zone (-) | 0.00 |
| FAR area (1.75) FAR | | <u> </u> |
| AR Area | | <u> </u> |
| et FAR Area (1.40) | | 155.91 |
| R Area (0.35) | | 39.06 |
| uiltUp Area | | 254.91 |
| uiltUp Area | | 254.91 |
| | | |
| 8/2020 5:09:18 | | |
| 0/2020 0.00.10 | | |
| | | |
| | | |
| | | |
| | | |
| COVERAGE AREA) | | |
| ned) olished) | | |
| | | |
| | | |
| | IOLDER'S SIGNATU | IRF |
| GIAI | IULULING SIGNAID | |
| ADDRES | ss with id numb | ER & |
| NUMBE | R: | |
| SHNA MAG | CHAR.C.R. | |
| | | |
| |), 19TH CROSS, 1ST | AND 3RD BLOCK, |
| AR EAST | , BANGALORE. | |
| | | |
| | | |
| | | |
| | | |
| | | |
| | | |
| | | |
| T/ENGIN | NEER/SUPERVISOF | r 's signature |
| IAR. R | , | |
| | 3TH A CROSS,29TH M | |
| • | | |
| , BANGAL | ORE. BCC/BL-3.6/E:33 | 91:09-10 |
| | 1 . 1 | |
| \square | Loudena | x |
| Ĭ. | J. malina | |
| d' | | |
| | | |
| TLE : | | |
| · · | | |
| | ROPOSED RESIDENTIA | |
| `` | NO.421), 19TH CROSS, | |
| | NGALORE. WARD NO.16 | |
| . AFTER DI | SMANTLING THE EXIST | ING BUILDING. |
| | | |
| | | |
| TITLE : | | 1 |
| | | |
| | | |
| : 1 | | |
| : 1 | | |